

What do we already know?

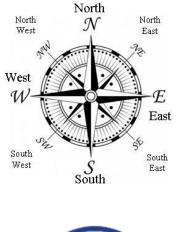
So far...


In Key Stage One, you used a range of maps and globes to identify the UK.

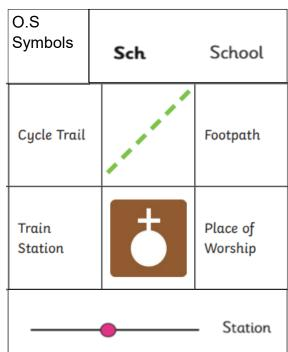
In Key Stage One, you learnt about some of the geographical features of the countries in the UK.

In Key Stage One, you learnt about the difference between seas and oceans.

In Year Three, you learnt about why Egyptian people chose to settle by the River Nile.







Key Vocabulary	
Compass	A compass is a tool for finding direction. The needle, which can spin freely, always points north.
Distributaries	The opposite of a tributary is a distributary. Distributaries, where rivers branch off to form smaller
Mouth	The mouth is where a river flows into a large body of water, such as an ocean.
Ordnance Survey map	Great Britain's national mapping agency is called Ordnance Survey or OS. It carries out the official surveying of GB, providing the most accurate and up-to-date geographic data, relied on by government, business and individuals.
River	A large natural stream of water flowing in a channel to the sea, a lake, or another river.
Source	The start of a river is called the source.
Spring	A place where water emerges naturally from the ground.
Tributary	A river or stream flowing into a larger river or lake.
Watermill	A building equipped with machinery, powered by a waterwheel.